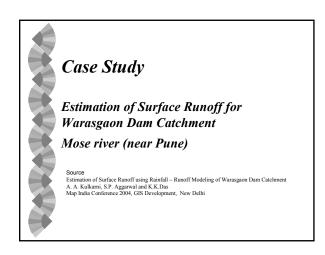
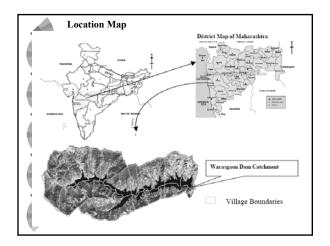

Satellite Remote Sensing & GIS for Rainfall-Runoff Modelling Prof. D. Nagesh Kumar Dept of Civil Engg

IISc, Bangalore, India URL: http://civil.iisc.ernet.in/~nagesh







Materials and Methods

- · Satellite images of IRS IC LISS III (4th February 2002) & IRS - IC PAN (30th January 2002) were used for land use/land cover mapping
- Digital Elevation Model (DEM) was created using contour map for deriving slope map of Mose river catchment in GIS domain.

