


Prof. D. Nagesh Kumar

Department of Civil Engineering Indian Institute of Science Bangalore – 560 012, India http://www.civil.iisc.ernet.in/~nagesh

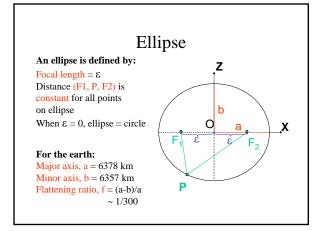
Outline

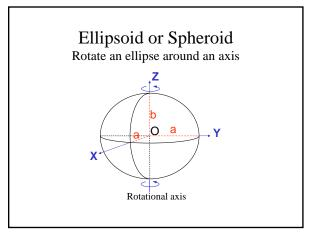
• Geodesy and map projections

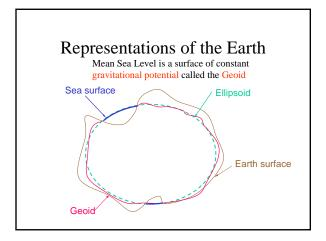


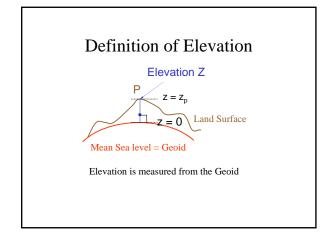
Geographic Coordinates (ϕ , λ , z)

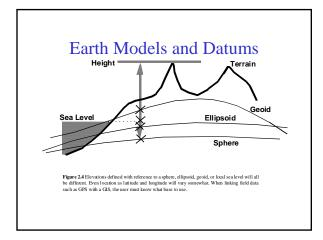
- Latitude (φ) and Longitude (λ) defined using an ellipsoid, an ellipse rotated about an axis
- Elevation (z) defined using geoid, a surface of constant gravitational potential
- Earth datums define standard values of the ellipsoid and geoid

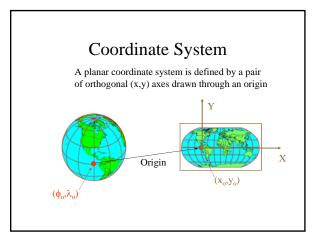


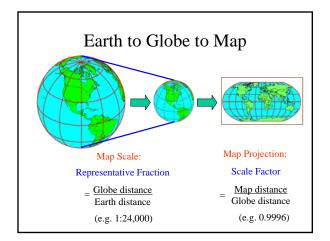


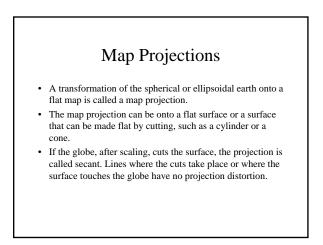


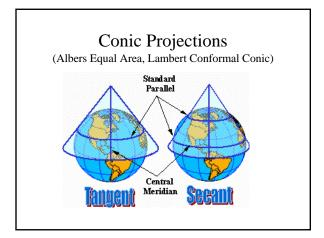


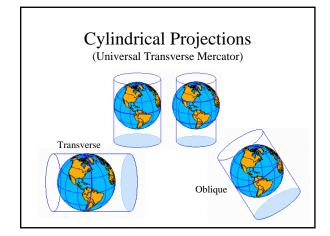


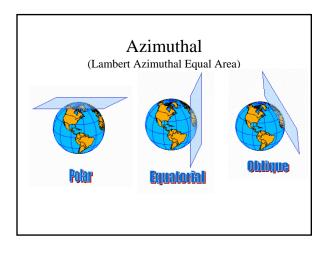


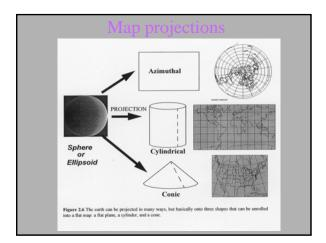


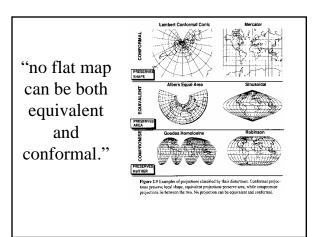


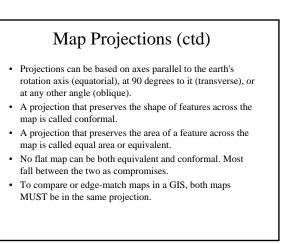


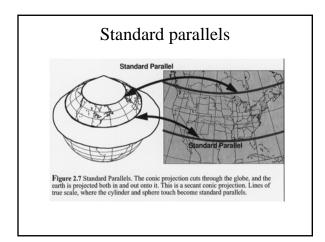


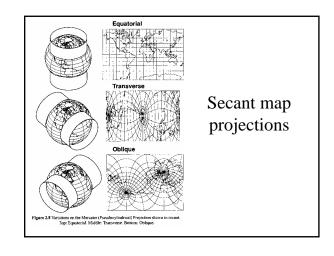






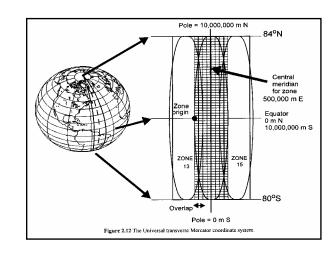






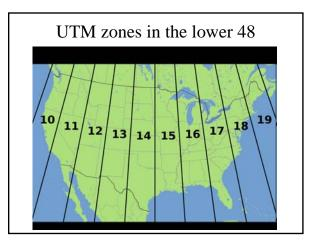
Coordinate Systems

- A coordinate system is a standardized method for assigning codes to locations so that locations can be found using the codes alone.
- Standardized coordinate systems use absolute locations.
- A map captured in the units of the paper sheet on which it is printed is based on relative locations or map millimeters.
- In a coordinate system, the x-direction value is the easting and the y-direction value is the northing. Most systems make both values positive.



Coordinate Systems for the US

- Some standard coordinate systems used in the United States are
 - geographic coordinates
 - universal transverse Mercator system
 - military grid
 - state plane
- To compare or edge-match maps in a GIS, both maps MUST be in the same coordinate system.

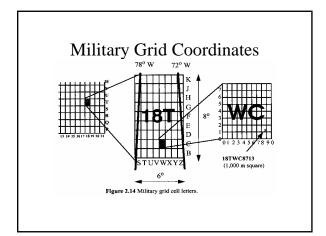


UTM zones in the lower 48

The UTM system divides the surface of the Earth between 80° S latitude and 84° N latitude into 60 zones, each 6° of longitude in width and centered over a meridian of longitude. Zones are numbered from 1 to 60. Zone 1 is bounded by longitude 180° to 174° W and is centered on the 177th West meridian. Zone numbering increases in an easterly direction.

Each of the 60 longitude zones in the UTM system is based on a transverse Mercator projection, which is capable of mapping a region of large north-south extent with a low amount of distortion. By using narrow zones of 6 (or up to 800 kmm) in width, and reducing the scale factor along the central meridian by only 0.0004 (to 0.9996, a reduction of 1:2500) the amount of distortion is held below 1 part in 1,000 inside each zone. Distortion of scale increases to 1.0010 at the outer zone boundaries along the equator.

The secant projection in each zone creates two standard lines, or lines of true scale, located approximately 180 km on either side of, and approximately parallel to, the central meridian. The scale factor is less than 1 inside these lines and greater than 1 outside of these lines, but the overall distortion of scale inside the entire zone is minimized.



GIS Capability

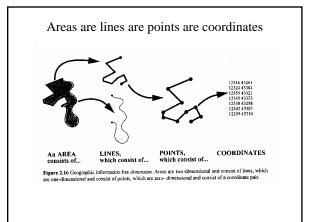
- A GIS package should be able to move between
 - map projections,
 - coordinate systems,
 - datums, and
 - ellipsoids.

Geographic information

- Characteristics
 - volume
 - dimensionality
 - continuity

Building complex features

- Simple geographic features can be used to build more complex ones.
- Areas are made up of lines which are made up of points represented by their coordinates.
- Areas = {Lines} = {Points}



Properties of Features

- size
- distribution
- pattern
- contiguity
- neighborhood
- shape
- scale
- orientation.

